Time-Bounded Essential Localization for Wireless Sensor Networks

Wei Cheng, Member, IEEE, Nan Zhang, Member, IEEE, Xiuzhen Cheng, Senior Member, IEEE, Min Song, Senior Member, IEEE, Dechang Chen, Member, IEEE

Abstract—In many practical applications of wireless sensor networks, it is crucial to accomplish the localization of sensors within a given time bound. We find that the traditional definition of relative localization is inappropriate for evaluating its actual overhead in localization time. To address this issue, we define a novel problem called *essential localization*, and present the first rigorous study on the essential localizability of a wireless sensor network within a given time bound. Additionally we propose an efficient distributed algorithm for time-bounded essential localization over a sensor network, and evaluate the performance of the algorithm with analysis and extensive simulation studies.

Index Terms—Relative localization, essential localization, wireless sensor networks, time-bounded localization.

•

1 Introduction

1.1 Time-Bounded Localization

Many military and civil applications of wireless sensor networks require the sensors to be aware of their positions in the physical space [1], [2], [3], [4]. Such positions can be described as either absolute locations (e.g., a combination of latitude, longitude, and altitude) or relative ones (i.e., the location of a sensor relative to others). The localization problem has been extensively studied in terms of both theoretical analysis on the localizability of a sensor network [5], [6], [7] and practical techniques for the actual positioning of sensors [8], [9].

Missing from the existing research, however, is the localization of sensors within a given period of time. Such a *time-bounded* localization is extremely important for many practical applications. Consider a battlefield scenario as a simple motivating example. The localization of sensors must be accomplished within a short period of time because i) it is on the critical time path - i.e., a sensor has to position itself first before annotating the monitored data with geographical information, and ii) the localization process in general requires message exchanges between sensors, making the network more likely to be detected by the enemy. Thus, it is critical for the localization process to complete within a given time bound.

1.2 Outline of the Technical Results

We find that the traditional definition of relative localization - i.e., a process which terminates when all sensors obtain their locations in the same coordinate system - is inappropriate for evaluating the actual efficiency of localization in practice. The main reason lies in that part of the localization process can be seamlessly integrated into subsequent payload transmissions without incurring additional communication overhead. For example, we shall demonstrate later in this paper that for a given sensor network topology, localization may require an arbitrarily

long period of time according to the traditional definition, but indeed it only needs the time of transmitting a short message before allowing every pair of nodes to have their positions automatically transformed into one coordinate system.

1

In this paper, we re-examine the definition of relative localization and define *time-bounded essential relative localization*, a novel problem that captures the minimum amount of time required by localization before it can be integrated with regular payload transmissions. Based on the definition, we present the first rigorous study on the essential localizability of a wireless sensor network within a given time bound. We also propose an efficient distributed algorithm to perform time-bounded essential localization over a sensor network.

For physical localization in a sensor network, there must exist multiple *anchor nodes* that are capable of acquiring their physical locations from outband channels (e.g., through a GPS module). Intuitively, if the number of anchors is large enough, the network can always be localized in any time bound. However, in practice there can be only a small number of anchor nodes because of the high cost. Thus, in analogy to essential relative localization, we define the problem of *time-bounded essential physical localization* and analyze its complexity. Furthermore, we show that our distributed algorithm for essential relative localization can also be used to solve the problem of essential physical localization in polynomial-time.

The rest of the paper is organized as follows. In Section 2, we introduce the preliminaries for localization in wireless sensor networks. The problem of time-bounded essential (relative and physical) localization is defined in Section 3. Its complexity from a centralized view is analyzed in Section 4. Section 5 describes our distributed algorithm for time-bounded essential localization. Section 6 presents our simulation evaluation of the proposed algorithm. We briefly review the related work in Section 7, followed by the conclusion in Section 8.

2 PRELIMINARIES

2.1 Graph Model and Basic Notations

Graph Model: We model a sensor network as a graph G(V,E) in which each vertex $v\in V$ represents a sensor. For the purpose of this paper, we assume all sensors to have an equal communication range. Thus, we consider the graph to be undirected, with an edge e=(i,j) between two vertices i and j iff their corresponding sensors are within range to communicate with each other.

Fig. 1 depicts an example of such a graph model which we shall use as a running example. There are 5 nodes in the figure connected by 9 edges. Nodes 1, 2, 3, 4 are interconnected with each other while 5 is connected with 2, 3, 4 only.

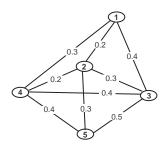


Fig. 1. An example graph modeling a sensor network of five nodes, with the real numbers associated with the edges being the range distances.

Relative and Physical Locations: In general, the location of a sensor node in a d-dimensional space can be specified by a (d+1)-dimensional vector

$$(ID, t_1, \ldots, t_d),$$

where ID is a unique identifier of the d-dimensional coordinate system, and t_i is the corresponding coordinate of the sensor node at the i-th dimension. For the sake of simplicity, we consider all sensors to be distributed in a 2-dimensional space, and denote the relative location of each sensor by (ID, x, y). Without causing ambiguity, we denote the physical location of a sensor by (x, y).

Round of Communications: Finally, we define the granularity of time for evaluating the efficiency of a localization algorithm over a wireless sensor network. In particular, we define a *round of communications* as the amount of time required for a sensor with a degree deg to broadcast a message of length O(deg) to all its neighbors and to receive a message of length O(deg(i)) from each of its neighbors, where deg(i) is the degree of the ith neighbor.

2.2 Multi-Lateration-based Localization

Forming the basic primitive of our study is the multilateration-based localization technique - i.e., the ability of each sensor to measure its distance with the neighboring sensors and to determine its relative position based on the

1. In this paper we use sensor, node, sensor node, and vertex interchangeably. measured distances. For the purpose of this paper, we do not consider the details of lateration (interested readers are referred to [10] for the details on the principles of lateration), but instead, formulate it as a pre-processing stage with the following two steps:

- In the first step, each sensor measures its distance to each of its neighbors and stores the measured distances in a distance table as depicted in Table 1. Note that d(i,j) is the distance between sensors i and j. Also in this step, each sensor broadcasts its distance table (to all of its neighbors). Thus, in one-round of communications, each sensor i broadcasts a message of length $O(\deg(i))$, where $\deg(i)$ is the degree of node i. For example in Fig. 1, node 5 broadcasts the following message: $\{(5,0),(2,0.3),(3,0.5),(4,0.4)\}$, which is received by nodes 2,3,4.
- In the second step, each sensor computes its relative position to its neighbors based on its own distance table and the distance tables received from the neighboring nodes. To understand how such a positioning process works, consider a sensor node i. Let N(i) be the set of neighboring sensors of i. If three nodes $j, k, h \in N(i) \cup \{i\}$, where $j \neq k \neq h$, are interconnected with each other 2 and non-collinear, then ihas the knowledge of d(j, k), d(j, h), and d(k, h) after receiving all broadcasted messages. Based on such information, i can construct an orthogonal coordinate system as follows. First, it sorts j, k, and h in an increasing order of their IDs. Without loss of generality, let such an order be $\langle j, k, h \rangle$. Then, it constructs a coordinate system by assigning the location of j to (0,0), the location of k to (d(j,k),0), and the location of h to $(d(j,h) \times \cos(\theta), d(j,h) \times \sin(\theta))$, where θ is the angle formed by the edges (j, k)and (j,h). Note that θ can be obtained through the Law of Cosines, and that the constructed coordinate system is unique in 2D because j, k and h are noncollinear. In the example shown in Fig. 1, node 5 is capable of constructing a coordinate system under which the coordinates of 3, 4, 5 are (0, 0), (0.4, 0),and (0.3125, 0.3903), respectively. This step incurs no message exchange, and the storage overhead of each sensor i is $O(\deg^2(i))$.

In multi-lateration-based localization, each localized node³ should broadcast its position to help its neighbors' localization process. Therefore *one round of communication* refers to the total time required by the localized nodes to broadcast their positions and to receive their localized neighbors' broadcasts. The to-be-localized nodes, on the other hand, have to wait for one or more rounds in order to get the position information of 3 non-collinear neighbors. A to-be-localized node becomes a localized one after obtaining the distance information to three localized neighbors. We employ the *number of communication rounds* as a metric to quantify the time required to localize the network.

^{2.} Note that one of j, k, or h might be i.

^{3.} A localized node is one whose position is available.

NodeID	Distance
j_1	$d(i, j_1)$
j_2	$d(i, j_2)$
$j_{deg(j)}$	$d(i, j_{deg(j)})$

TABLE 1
The distance table of sensor i with deg(j) neighbors $j_1, \dots, j_{deg(j)}$

3 TIME-BOUNDED ESSENTIAL LOCALIZATION

In this section, we define a new problem of *time-bounded* essential localization. In particular, we first explain the deficiency of the traditional evaluation on the overhead of localization time, and then formally define two variants of the time-bounded essential localization for relative and physical positioning.

3.1 The Objective of Essential Localization

Traditionally, a relative localization process is considered accomplished only if all sensors are positioned in the same coordinate system. Nonetheless, we argue that this is not a proper definition for evaluating the overhead of localization because part of such a process can be seamlessly integrated into the subsequent transmissions of valuable payload information, incurring little extra overhead.

To understand why, consider an example of relative localization as depicted in Fig. 2. With the traditional definition, at least h rounds of communications are required for localization because the radius of the network is h. For example, to localize the network under the coordinate system $\langle h, h', h'' \rangle$, which is noted as $\langle h \rangle$ for short, h rounds of flooding are required to send the information of $\langle h \rangle$ to the nodes 0 and 2h, the two farthest nodes from $\langle h \rangle$. Moreover, the results are the same even if each node starts localizing by constructing a Local Coordinate System (LCS) itself instead of waiting for the information from $\langle h \rangle$. The reason is that the traditional definition requires all the nodes to be localized in the same coordinate system. In other words, the nodes' positions under their LCSs need to be transformed to their corresponding positions under a unique global coordinate system. To transform between two 2D LCSs, a sufficient and necessary condition is that at least three noncollinear nodes are aware of their positions in both LCSs. As a result, each node needs to wait for the information to perform the coordinate system transformation, which also requires at least h rounds of flooding to transform all LCSs to a unique global coordinate system for the example in Fig. 2.

In practice, however, one-round of communications might be sufficient for the network shown in Fig. 2. Consider the case where sensor 0 is supposed to transmit a message M as well as its own position (x_0, y_0) to node 2h (which can be either a sensor or a sink). Suppose that the routing protocol transmits M through $1, 2, \ldots, h, h + 1$

 $1,\ldots,2h-1,2h$. Note that the ultimate objective of localization is for node 2h to be able to understand the locations of 0 and itself in the same coordinate system. This objective can be achieved with exactly one-round of localization communications plus coordinate transformations during the regular payload message transmissions.

Let's take a look at the details. In the pre-processing stage, nodes $i,\ i'$ and i'', where 0 < i < 2h, select the coordinate system $\langle i \rangle$, and localize themselves and their direct neighbors in $\langle i \rangle$. Nodes 0 and 2h localize themselves in $\langle 1 \rangle$ and $\langle 2h-1 \rangle$, respectively. Then, each sensor broadcasts its selected coordinate system as well as the coordinates of itself and its neighbors in the selected coordinate system.

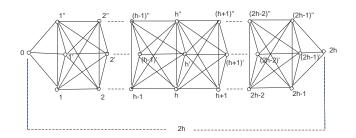


Fig. 2. An example network localizable with one-round of communications.

Clearly, neither node 0 nor node 2h can position each other in the same coordinate system after this single round of communications. Nonetheless, all future steps needed for localization can be embedded into the actual transmissions of the payload information without incurring any additional communication overhead.

After this single round, node 0 positions itself in the coordinate system $\langle 1 \rangle$. Let LCS_1 be the ID of this coordinate system and (x_0^1,y_0^1) be the coordinates of node 0 in LCS_1 . What node 0 sends to node 1 during the payload transmission is

$$\langle M, (x_0^1, y_0^1) \rangle. \tag{1}$$

Note that the length of this message is the same as that when 0 knows its position in a global coordinate system.

After receiving (x_0^1, y_0^1) , the processing by node 1 is as follows. First, from the information it learns during the pre-processing step, node 1 is aware of the coordinates of 2, 2', 2'' in LCS_1 . Since during the single round of communications, node 2 has broadcasted the positions of itself, 2', and 2'' in the coordinate system LCS_2 , node 1 also knows the positions of 2, 2', 2'' in LCS_2 . This enables node 1 to construct a linear transformation between the two coordinate systems.

Now what node 1 does is to transform the location of node 0 from LCS_1 to LCS_2 , and then transmit $\langle M, (x_0^2, y_0^2) \rangle$ to node 2, where (x_0^2, y_0^2) are the coordinates of node 0 in LCS_2 . Again, the message length remains the same as if a global coordinate system exists. We can derive in analogy that the final message received by node 2h is $\langle M, (x_0^{2h-1}, y_0^{2h-1}) \rangle$. Since node 2h can also infer its own

location in LCS_{2h-1} based on the information it receives during the pre-processing stage, the ultimate objective of relative localization is achieved - i.e., node 2h learns the locations of both 0 and itself in the same coordinate system.

One can see from this example that it is unfair to attribute O(h)-round of communications to the relative localization process (as in the traditional definition) because the communication overhead incurred by localization is only one round - after which localization incurs only computation overhead for coordinate transformation. Note that the time taken by one round of communications is defined to be the maximum amount of time for a node to broadcast its positioning information and to receive its neighbors' broadcastings.

It is important to understand that such an improvement depends on the network topology, the selected coordinate system, and the employed routing protocol. For example, the communication overhead of localizing the network shown in Fig. 3 includes two rounds of communications when packets are routed from node 0 to 4 via the shortest path that passes node 3 when LCS_1 and LCS_2 are selected to localize nodes 0, 1, 1', 1'' and nodes 2, 2', 2'', 4, respectively, in the pre-processing stage. After the first round of broadcasting, node 0 is aware of the positions of nodes 1, 1', 1'' in LCS_1 , but not in LCS_2 . To compute their positions in LCS_2 , another round of communications is needed. In other words, node 0 needs two rounds of communications to get sufficient information for LCS_1 and LCS_2 transformation. Note that node 3 is not localizable, and that only one round of communications is needed if packets are routed through 1 and 2 to reach 4.

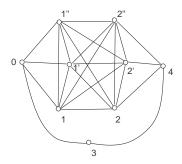


Fig. 3. An example network that requires two rounds of communications in order for the packets to be routed from 0 to 4 via the shortest path.

From the above discussions, we argue that the objective of a localization process should be to provide each node sufficient information such that any future transmissions of the payload information can automatically integrate the locations of the source and destination into the same coordinate system. This is a weaker requirement than having all sensors share the same coordinate system immediately after the localization process. We formally define this new objective as follows:

Definition 3.1: (The Objective of Essential Relative Localization) Essential relative localization is accomplished

if and only if for any pair of nodes i, j in the network, there exist a sequence of coordinate systems $LCS_{i_1,j_1,k_1}, \cdots, LCS_{i_h,j_h,k_h}$ such that

- i can position itself under LCS_{i_1,j_1,k_1} ;
- j can position itself under LCS_{i_h,j_h,k_h} ;
- For any $s \in [1, h-1]$, there exists a sensor u such that u is capable of transforming a position between LCS_{i_s,j_s,k_s} and $LCS_{i_{s+1},j_{s+1},k_{s+1}}$.

The key idea of essential localization is to avoid the unnecessary communications for localization. The objective of essential localization is quite broad. Some nodes could be essentially localizable even if they can not be localized in any LCS after k rounds of communications. Fig. 4 shows such an example, where the network N is essentially localizable after k rounds of communications but the outside node 1, which does not belong to N, can not be localized by any of the LCSs in N because its neighbors have not yet been localized in a global coordinate system. However, as N is essentially localizable, nodes 2, 3, and 4 will be eventually localized in a global coordinate system, and thus node 1 will become localizable. Therefore, we mark the network shown in Fig. 4 (the network N plus the outside node 1) as k-round essentially localizable.

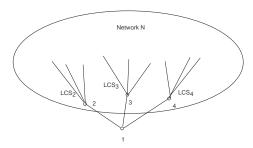


Fig. 4. A network that is essentially localizable with an essentially localizable outside node 1.

Furthermore, outside nodes that are essentially localizable can also contribute to the essential localizability of the whole network. In Fig. 5, N_1 and N_2 are two essentially localizable subnetworks, and node 1 is an outside node of both N_1 and N_2 . N_1 and N_2 can be eventually localized in LCS_{N_1} and LCS_{N_2} , respectively. Since node 1 has three neighbors in each of N_1 and N_2 , it is essentially localizable in both LCS_{N_1} and LCS_{N_2} . Then the whole network (the union of N_1 , N_2 , node 1, and the associated edges) is also essentially localizable because nodes 1, 2 and 3 can be eventually localized in both LCS_{N_1} and LCS_{N_2} , which implies that the two LCSs are mutually transformable.

3.2 Formal Definitions

Based on the objective of essential relative localization, we shall define the concept of k-round essential localization and the problem of time-bounded essential localization for relative and physical positioning.

Definition 3.2: (k-round essential localization) In k-round essential localization, sensors intend to localize

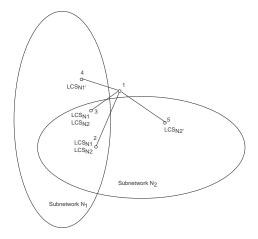


Fig. 5. An example essentially localizable network with subnetworks N_1 and N_2 , and an essentially localizable outside node 1.

themselves under their local coordinate systems during the first k rounds of communications; after that, they can localize themselves only through transferring positioning information among the available LCSs.

Definition 3.3: (Time-Bounded Relative Localization) A wireless sensor network is k-round localizable if and only if there exists an algorithm that accomplishes the essential relative localization within k rounds of communications.

This definition reflects our novel view of the relative localization: it is accomplished within a bounded time, i.e., after k rounds of communications, the subsequent payload transmissions can be used to transform the positions of communicating nodes into the same coordinate system without extra communication overhead.

Note that this definition may not be applicable to all sensor networks - for a sensor network whose topology is a disconnected graph, it is not localizable even when $k \to \infty$ because the distance between two disconnected sensors can never be determined.

Such a situation changes in physical localization, however, because anchor nodes can be placed into isolated components of a network for positioning all sensors in the physical coordinate system. In an extreme case, if each sensor is within the communication range of three anchors, the pre-processing step is sufficient for positioning every sensor. Thus, the definition of localizability for physical localization must involve both the number of communication rounds required for localization and the number of anchor nodes deployed to a network.

Definition 3.4: (Time-Bounded Physical Localization) A wireless sensor network is k-round localizable with ℓ anchors if and only if there exists a location configuration of ℓ anchors $\alpha_1, \ldots, \alpha_\ell$ and a localization algorithm that terminates within k rounds of communications such that for any sensor i, there exist at least three anchors $\alpha_u, \alpha_v, \alpha_w$, and for each of these anchors, say α_u , there exist a sequence of coordinate systems $LCS_{i_1,j_1,k_1},\ldots,LCS_{i_h,j_h,k_h}$ satisfying

- i. i can position itself under LCS_{i_1,j_1,k_1} ;
- ii. α_u can position itself under LCS_{i_h,j_h,k_h} ;
- iii. For any $s \in [1, h-1]$, there exists a sensor v such that v is capable of transforming a position between LCS_{i_s,j_s,k_s} and $LCS_{i_{s+1},j_{s+1},k_{s+1}}$.

One can see from the definition that if a sensor network is k-round localizable with 3 anchors, it must be k-round localizable for relative localization. To understand why, we observe that the sequence of coordinate systems specified in Definition 3.4 is invertible. With 3 anchors, for every pair of sensors i and j, there must exist an anchor, say α_1 , with which both i and j are connected through a sequence of coordinate systems. The concatenation of these two sequences defines a sequence that connects i and j, and thus fulfills the localizability requirement for relative localization.

4 COMPLEXITY ANALYSIS FOR TIME-BOUNDED LOCALIZATION

4.1 Preliminaries

In order to analyze the complexity of localizing a given network in a given time-bound, we assume that the following parameters are available: the time bound k, the network size N, the network diameter α , and the maximum node degree β . We start our analysis from a sensor's *local k-hop graph*, the induced graph of the sensor's neighbors within k-hop distance. Lemma 4.1 claims that a sensor's local k-hop graph covers all the possibilities that can make the sensor localizable in k rounds of communications.

In a graph, there might exist multiple anchors and multiple possible LCSs because every three mutually connected nodes can construct a LCS. The localization process can start from a subset of anchors and/or a subset of LCSs. We denote the set of the selected anchors and/or LCSs as a *combination*. In the (d+1)-lateration localization for d-dimensional space, a necessary and sufficient condition for a node's localizability is that the node has (d + 1)direct localizable neighbors to which it has the distance information. Then, to localize the node in k rounds of communications, those (d+1) direct neighbors should be localized within (k-1) rounds of communications. With the same reasoning, we claim that any of the node's h-hop neighbors could contribute to the node's localizability only if it can be localized within (k-h) rounds of communications. Therefore, the anchors or the local coordinate systems that are (k+1)-hop away from the node do not help with the node's localizability in k rounds of communications.

Lemma 4.1: All the combinations of the anchors and/or the local coordinate systems that can cooperate to localize a node under some LCS in k rounds of communications reside in the node's local k-hop graph.

Proof: The statement is true for the combination of anchors because anchors located at more than k-hop away can not contribute to the localization of the node in k rounds of communications.

Let C be a node that is more than k-hop away from the to-be-localized node S. Assume that C participates in constructing a local coordinate system LCS_c that contributes to node S's localization in k rounds of communications. Then, there must exist a node T that can be localized in LCS_c , and T is essential to localize the node S in k rounds of communications. Without loss of generality, we assume that T is localized in LCS_c at the tth round of communications. This means that T is at most (k-t)-hop away from S in order to localize S in k rounds of communications, and that T is at most t-hop away from C in order to be localized by LCS_c at the tth round of communications. Therefore, the hop distance between C and S is at most t, which contradicts our assumption. Thus, the statement is true for the combination of local coordinate systems.

For a given network G(V,E), the number of nodes in a node's local complete k-hop graph is $O(\beta^k)$, where β is the maximum node degree. For each node, it can participate in constructing $O(\beta^d)$ number of local coordinate systems in the d-dimensional space. Then, there exist in total $O(N \times \beta^d) = H$ number of possible LCSs in the network, where N is the network size. In a node's local k-hop graph, there exist $O(\beta^{d+k})$ number of possible LCSs; and the number of all possible combinations of the LCSs is $2^{O(\beta^{d+k})} = M$. For better elaboration, a combination of the LCSs is denoted as a *Cooperating LCS (CLCS)*.

For each CLCS, as the number of communication rounds for localization is bounded by k, it takes $O(k \times \beta^k) = P$ time to identify the nodes that can be localized under some LCS of the CLCS. Therefore, it takes $O(P \times M \times N)$ time to figure out which node can be localized under which LCS after k rounds of communications. Note that the time complexity is polynomial to N.

In the following, we begin with analyzing the complexity of time-bounded relative localization.

4.2 The Complexity of Time-Bounded Essential Relative Localization

A necessary and sufficient condition for mutually transforming coordinates between two LCSs is that there exist at least (d+1) nodes that are aware of their positions in both LCSs in the d-dimensional space. According to Section 4.1, each possible LCS_i , $1 \le i \le H$, can obtain its A_i , the set of nodes that can be localized under LCS_i in k rounds of communications, in polynomial-time. Then, it takes at most $O(N \times H^2)$ time to transform all the LCSs into a **Locally** Unique Coordinate System (LUCS) through enumeration. Considering the essentially localizable nodes outside the network and their contributions to the network's k-round essential localizability, it takes at most $O(N^2) \times O(N \times H^2)$ time in total to eventually transform all the LCSs into the LUCS. Note that there might exist multiple LUCSs when the network is not essentially localizable in k rounds of communications. We call each LUCS an isolated LCS island. An isolated LCS island is a set of mutually transformable LCSs. Any two LCSs in two different islands are not transformable to each other.

Therefore, the complexity of checking whether a given network can be essentially relatively localized in k rounds of communications is polynomial to N, which is the number of nodes in the network. Let α be the network diameter. It takes at most $T = O(N \times H \times \alpha) \times O(N^2) \times O(N \times H^2)$ time, which is also polynomial to N, to figure out whether the network is localizable in k rounds of communications, and to obtain the minimum k that guarantees the network's localizability.

4.3 The Complexity of Time-Bounded Essential Physical Localization

Following the results presented in Section 4.2, we study the complexity of time-bounded physical localization in this subsection. According to Definition 3.4, we should address the following questions for time-bounded physical localization.

- 1) Given a network G and the deployed anchors, is the network essentially physically localizable in k rounds of communications?
- 2) Given a network G and the deployed anchors, is the network localizable? If yes, what is the minimum required communication rounds k?
- 3) Given a network G and k, how should the anchors be deployed such that the network is localizable in k-round of communications and the number of anchors is minimized?

To answer these questions, we construct a new graph $G_T(V_T, E_T)$, where $V_T = V_U \cup V_N \cup V_A$ and $E_T = E_{UN} \cup E_{UA}$, with V_U , V_N , V_A , E_{UN} , and E_{UA} being defined as follows:

- LUCS set V_U , where each node represents a Locally Unique Coordinate System;
- To-be-localized node set V_N , where each node represents a to-be-localized node in the network G;
- Candidate anchor set V_A , where each node represents a potential anchor node in the network G;
- Dominating edge set E_{UN}, where each edge joints a LUCS node in V_U and a node in the to-be-localized node set V_N if the node in V_N can be localized under the LUCS in k rounds of communications;
- Anchor edge set E_{UA} , where each edge joints a LUCS node in V_U and a node in the candidate anchor set V_A if the node in V_A can be localized under the LUCS in k rounds of communications.

Note that it takes polynomial-time to construct the graph G_T according to the analysis in Section 4.2. For the first question, it is equivalent to the problem of finding whether there exists a set $V'_U \subseteq V_U$ such that each node in V_N is dominated by at least one node in V'_U , and that each node in V'_U connects to at least three nodes in V_A . Obviously, this problem can be easily solved in polynomial-time. To answer the second question, we need to construct G_T and to check whether the network G is essentially physically localizable in k rounds of communications for each possible k. According to the analysis presented in Section 4.2, k is upper-bounded by $O(N \times H \times \alpha)$. Therefore, the

time complexity of answering the second question is also polynomial.

For the third question, the solution set $V'_A \subseteq V_A$ should simultaneously satisfy the following three requirements.

- For any $V'_U \subseteq V_U$, each node in V'_U is dominated by at least three nodes in V'_A .
- Each node in V_N is dominated by at least one node in $V'_U. \\ \bullet \ |V'_A| \ \text{is minimized}.$

It is easy to conclude that the hitting set problem [11] is a degeneration of the above problem. Therefore, generally speaking, the third question is NP-hard. Intuitively, it is related to the dominating set and connected dominating set problems, with both being proved to be NP-hard [12], [13]. There exist many effort [14], [15], [16], [17] to construct a connected dominating set in sensor networks. A survey of these algorithms can be found in [18]. Nevertheless, none of the proposed algorithms could be applied to solve the time-bounded essential localization problem because they focus on the 1-hop 1-dominating set problem. Moreover, the practical constraint also makes it impossible to construct the graph G_T in real-world implementations. On the other hand, the time-bounded essential localization problem is more likely to be related to the k-hop (d+1)-dominating set problem, in which a node should either be a dominator or be dominated by (d + 1) dominators within k-hop away. Distributed algorithms for the k-hop 1-dominating set problem, which is proved to be NP-hard [12], are reported in [19] and [20]. To our knowledge, none of the existing works focuses on the k-hop (d+1)-dominating set problem for a positive integer d. Furthermore, solutions for the k-hop (d+1)-dominating set problem can only produce necessary solutions for the time-bounded localization problem, because they can at most guarantee k-hop (d+1)-dominating graphs, which are insufficient for localizability as reported in Section 7.

In our investigation, the most related research to the timebounded essential physical localization problem is the *Fast* Information Propagation problem proposed in [21]. This problem intends to extract the minimum size of nodes for initial activation such that information could be sent to all the nodes in the given social network within a bounded time. It has been proved [21] that the fast information propagation problem is NP-hard when the time bound (number of hops) is 1 and the number of dominators is $\beta/2$, which is half of the maximum node degree. An approximate algorithm is also proposed in [21]. Under the same conditions, Zhu et al. [22] prove that the fast information propagation problem is APX-hard whether the initial active nodes are connected or not. Although the fast information propagation problem is a good match to our time-bounded essential localization problem, the 1-hop constraint makes the currently focused problem degenerate to be a variation of the dominating set problem. Therefore, as stated above, no existing result can be applied to our general time-bounded essential localization problem.

4.4 Analysis on Optimal Anchor Selection for Time-Bounded Physical Localization

In this section, we study the problem of how to select the minimum number of nodes as anchors so that the network can be physically localized in a given time bound. Note that we use the same notations as those in Sec. 4.3. Fig. 6 shows an example graph G_T , where $|V_U| \leq H$, and $|V_A| =$ $|V_N| = N$. Obviously, V_A and E_{UA} are the reflections (copies) of V_N and E_{UN} , respectively, when each node in V_N can be an anchor candidate. As indicated in Section 4.2 and Section 4.3, given the number of rounds k, the graph G_T can be constructed in polynomial time. Additionally, according to the objective stated in Section 3.1, each LUCS in V_U has at least 3 neighbors in V_N . Moreover, any two LUCS in V_U should have at most two common neighbors in V_N since otherwise they should be merged into one LUCS.

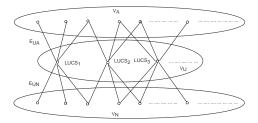


Fig. 6. An example G_T .

To physically localize the network, we first identify those isolated nodes that can not be localized by any LUCS. These isolated nodes have to be chosen as anchors. Then we look for a minimum subset of V_A such that the nodes in V_U , which are three-dominated by the selected subset, can dominate all the nodes in V_N . We set the nodes in the selected subset of V_A as anchors.

To find the minimum subset, an intuitive question to ask is: are all the LUCSs essential to localize the network? In other words, does each LUCS localize some nodes that can not be localized by other LUCSs? If the answer is Yes, the problem can be degraded to the three-dominating set problem. Unfortunately, the answer is No because the nodes, which can be localized by $LUCS_2$, can also be localized by either $LUCS_1$ or $LUCS_3$ as shown in Fig. 6. A possible solution to this problem is to employ enumeration on V_A , which has a time complexity of 2^N .

Our next goal is to find the lower bound of the minimum number of anchors to physically localize a network with diameter α in k rounds, which is denoted as N_A . Suppose that each node can be localized in some LUCSs. Then, the minimum number of LUCSs that can localize the whole network is lower bounded by $H' = \frac{\alpha^2}{k^2}$. This means that H' is the number of essential LUCSs to cover the whole network in k rounds. As any two of these essential LUCSs can share at most two common neighbors in V_N , we have

$$C_{\underline{N_A}}^3 = H' \tag{2}$$

which implies that any three nodes in the minimum required anchor set, whose cardinality is N_A , can construct an essential LUCS. Then, we can obtain the theoretical lower bound of the minimum number of anchors by solving (2), with N_A being the only unknown.

Theorem 4.1: Given a network with diameter α , the lower bound of the number of required anchors, which can cooperatively localize the network in k rounds, is $\underbrace{N_A = \max\{3, \lceil root_{min}^{positve} \rceil\}}_{\text{Note that } root_{min}^{positve}} \text{ is the minimum positive root of (2).}$

Note that $root_{min}^{positive}$ is the minimum positive root of (2). Although there exist some greedy methods for finding approximate solutions, we simply skip the discussions because they are centralized, which makes them inapplicable in wireless sensor networks. In the next section we propose a distributed approximate solution for the essential localization problem.

5 DISTRIBUTED ALGORITHM

In this section, we describe a distributed algorithm for time-bounded essential localization. From an algorithmic perspective, the objectives of essential localization for both relative and physical positioning are the same - i.e., to maximize the number of localized nodes at any given time bound.

5.1 Algorithm Design

The algorithm is depicted in Algorithm 1. The only input is the time bound - i.e., the maximum number of communication rounds that can be consumed by the localization process. The algorithm requires each sensor node to maintain the following data structures:

- A *position table*, which stores the positions of all 1and 2-hop neighbors of the sensor node under all local coordinate systems (LCS) constructed by the sensor.
- A LCS identification table, which specifies how each LCS is constructed (i.e., the IDs of all the sensors that define the LCS).
- A LCS transformation table, which specifies the transformation between each LCS in the LCS identification table and a Base LCS (BLCS). Note that each node has its own BLCS.

The BLCS is a LCS, which is constructed by the senor itself and two of its direct neighbors, such that the number of localized nodes under this LCS is no less than that by any other LCS in the node's 2-hop topology. The BLCS is determined as follows. At each communication round, a sensor broadcasts its 1-hop position table so that its neighbors can update their corresponding 2-hop position tables. Then, based on the 2-hop position table, each sensor constructs its BLCS by finding two of its 1hop neighbors such that i) these two neighbors are within the communication range of each other, and ii) the LCS constructed by the two neighbors and the sensor itself can localize the maximum number of sensors in the 2-hop topology. Note that this step can be achieved by brute-force searching and trilateration as the sensor is aware of its 2hop topology. The time complexity is $O(\beta^2)$, with β being the node degree. Once the BLCS is selected, three steps are

performed by the function *Update the LCS transformation table*: first, a sensor checks its position table to find all the LCSs that can be transformed to the BLCS; second, the sensor transforms all LCSs identified in the first step to the BLCS; finally, the sensor localizes more sensors based on the updated position table. The output of the algorithm includes the following information:

- Num_Island: The number of isolated LCS islands remaining in the network. Num_Island presents how many islands that are not globally transformable in the network if we run the proposed algorithm for an infinite number of rounds.
- *Iteration_Bound*: The max/min number of communication rounds required to connect all LCSs in every island (as defined above).
- Max_Localized: The number of localized sensors in the isolated LCS island that contains the largest number of localized nodes among all the isolated LCS islands.
- Num_Unlocalized: The number of unlocalized nodes in the network - i.e., the number of nodes that can not be essentially localized.
- Num_Anchors: The number of anchors required to physically localize the network.

Based on the outputs, a sensor network is k-round essentially relatively localizable if $Iteration_Bound \le k$, $Num_Island = 1$, and $Num_Unlocalized = 0$. For physical localization, a sensor network is k-round localizable when $Iteration_Bound \le k$. The number of required anchors is calculated by

$$3 \times Num_Island + Num_Unlocalized$$
 (3)

which means that each island has 3 anchors, and that each unlocalized node is an anchor. Note that (3) is an upper bound of the number of required anchors. As any two islands can have at most two common nodes, the lower bound of the required number of anchors is

$$2 + Num_{Island} + Num_{Unlocalized} \tag{4}$$

which implies that all the islands share the same two common nodes that have been chosen as anchors. The output $Num_{Anchors}$ is the upper bound defined in (3).

5.2 Algorithm Analysis

In this section, we shall first show that our algorithm is capable of positioning more sensors (through polynomial-time transformations among LCSs) than the traditional technique. Then we investigate the local optimality of our algorithm in selecting a BLCS. We prove that, within a sensor's 2-hop topology, the group of sensors that can be localized by the selected BLCS is a superset of those that can be localized by other LCSs that can also localize the sensor.

As multilateration is the basic approach adopted by each LCS to localize a network, there exists an order of the localized nodes for each LCS, in which each node except the three origins defining the LCS has at least three ancestor

Algorithm 1 Time bounded Localization Algorithm

```
1: iteration = 0;
2: while iteration < k do
       iteration = iteration + 1;
3:
       Subphase I: Broadcasting and Collecting
4:
5:
       if the LCS identification table has been updated
   then
          Broadcasts the update of the LCS identification
6:
   table:
7:
       end if
8:
       if the position table has been updated then
9:
           Broadcasts the update of the position table;
10:
       end if
       if the LCS transformation table has been updated
11:
   then
12:
          Broadcasts the update of the LCS transforma-
   tion table;
       end if
13:
       Collects all the messages from its neighbors;
14:
15:
       Subphase II: Localization
       Updates the LCS identification table;
16:
17:
       Updates the position table;
       Combines the LCS transformation table with the
18:
   received messages;
19:
       Selects a BLCS;
       Updates the LCS transformation table;
20:
       while the the position table has been updated do
21:
           Updates the LCS transformation table;
22:
       end while
23:
24: end while
```

25: Outputs the position table and the LCS transformation table;

26: 27: Functions:

function UPDATES THE LCS IDENTIFICATION TABLE 28:

Combines the LCS identification table with the received 29: messages:

30: end function

31: function UPDATES THE POSITION TABLE

32. Combines the position table with the received messages;

33: Localizes the nodes under LCSs;

34: end function

36:

35: function updates the LCS transformation table

Transforms the transformable LCSs to the BLCS;

Transforms the positions in the transformable LCSs to the 37: BLCS:

Updates the position table; 38:

39: end function

nodes. In other words, following that order all the nodes can be localized by the three origin nodes of the LCS. However, if randomly selecting three nodes in the ordered list, we can not guarantee the localizability of their ancestor nodes nor the localizability of all the nodes after them in the list. Note that we require the selected three nodes to be non-degenerative. Fig. 7 shows such an example, where there exist 6 localized nodes in LCS_{123} , with nodes 1, 2, 3 being the three origins. Nodes 4, 5, 6 can be localized in the order of $\langle 4, 5, 6 \rangle$ in LCS_{123} , but none of the origins can be localized by them.

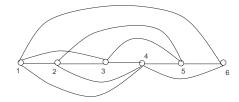


Fig. 7. An example to illustrate the ordered list of the localized nodes in LCS_{123} .

Note that if two LCSs can be mutually transformable, the intersection of their ordered lists of the localized nodes should have at least three degenerative nodes. According to the above analysis, it can be concluded that the nodes in the intersection can not guarantee the localizability of all the nodes in both lists. Therefore, we obtain the following theorem:

Theorem 5.1: Given a network and a set of anchors, the number of localized nodes by applying the proposed algorithm is larger than or equal to the number of localized nodes by applying the traditional multilateration localization method.

Proof: For any node in the ordered list of a LCS, it can obtain its physical position through position transformations when there exist at least three anchors in the list. Starting from these anchors, we can obtain a sublist of the LCS's list through the traditional multilateration localization method. This means that the LCS can localize all the nodes that can be localized by these anchors. Note that the ordered list starting from any anchor must be a sublist of some LCS. However, according to the above analysis, the sublist can not guarantee the localizability of the two original lists. Therefore, the proposed algorithm can localize all the nodes that can be localized by all the anchors, but not vice versa.

Within the 2-hop topology of a node there does not exist an edge to connect two 2-hop neighbors of the node because its 1-hop neighbors only broadcast their 1-hop topologies. Intuitively, for a node to construct a local optimal LCS that can localize the maximum number of nodes (including itself) in its 2-hop topology, it is sufficient to consider all the possible three-node combinations as LCS candidates, in which the three nodes should mutually hear each other. The time complexity of this enumeration procedure is $O(\beta^4)$, where β is the maximum node degree, because a LCS candidate can include at most one of the node's 2-hop neighbors. Nevertheless, as indicated by Theorem 5.2, the time complexity of our proposed BLCS selection method is $O(\beta^2)$. This theorem also proves that the proposed BLCS selection method is sufficient to find a local optimal LCS.

Theorem 5.2: In the proposed distributed algorithm, the selected BLCS is a local optimal LCS within the 2-hop topology of a node.

Proof: In the proposed distributed algorithm, we check all the LCS candidates that are constructed by the node itself and two of its direct neighbors to select a BLCS. We denote this type of LCS candidates as S(0,1,1), where 0 represents the node itself and 1 represents one of its 1-hop neighbors.

A possible LCS candidate can also be constructed by three of the node's 1-hop neighbors. We denote this type of LCS candidates as S(1,1,1), where 1 represents one of the node's 1-hop neighbors. Moreover, a possible LCS candidate can be constructed by one of the node's 2-hop neighbors and two of the node's 1-hop neighbors. We denote this type of LCS candidates as S(2,1,1), where 2 represents one of the node's 2-hop neighbors and 1 represents one of the node's 1-hop neighbors. Our proposed method only needs to check the LCS candidate set S(0,1,1).

Assume that an local optimal LCS is in the candidate set S(1,1,1). As all the three 1-hop neighbors that construct the local optimal LCS can mutually hear each other and the node itself connects to all of them, the LCS constructed by the node and any two of the three 1-hop neighbors can localize the other 1-hop neighbor. Therefore, all the three origins of the local optimal LCS can be localized by the newly constructed LCS that is in the set S(0,1,1). Then, the newly constructed LCS can localize all the nodes that can be localized by the local optimal LCS. Thus, the newly constructed LCS is a local optimal LCS.

Assume that a sensor's local optimal LCS is in the candidate set S(2,1,1). As the local optimal LCS can localize the sensor itself, it must be able to localize at least one more 1-hop neighbor. The LCS, which is constructed by this 1-hop neighbor and the other two 1-hop neighbors in S(2,1,1), can localize the 2-hop neighbors in the set S(2,1,1). Therefore, the newly constructed LCS, which is in the set S(1,1,1), can localize all the three origins of the local optimal LCS. Thus it is a local optimal LCS. According to the analysis of S(1,1,1), there must exist a local optimal LCS that is in the candidate set S(0,1,1).

In conclusion, checking only the candidate set S(0,1,1) is sufficient to find a local optimal LCS within a node's 2-hop topology. This means that our proposed BLCS selection method can find a local optimal LCS in $O(\beta^2)$ time.

Note that the result of Theorem 5.2 cannot hold if the communication edge between two nodes is not bidirectional.

6 SIMULATION EVALUATION

In this section, we use MATLAB simulations to evaluate the performance of our proposed algorithm for essential localization.

6.1 Simulation Settings

In our simulation, each sensor node runs our proposed localization algorithm. The topology of the sensor network is set up as follows: We consider a sensor network consisting of 100 nodes randomly deployed in a 2-dimensional square region with a size of 100×100 . we denote the region's border length and the number of sensors in the network by

d=100 and N=100, respectively. Thus the node density can be approximated by $\frac{N}{d^2}$. To control the network average node degree, we vary the node's communication range from R_1 to R_2 such that $R_1^2 \times \frac{N}{d^2} = 1$ and $R_2^2 \times \frac{N}{d^2} = 4$ - i.e., $R_1=10$ and $R_2=20$. This yields a node degree ranging approximately from 3 to 13. Note that the transmission ranges are the same for all the nodes at each simulation. The outcomes of all simulations are averaged over 50 i.i.d. random network instances.

6.2 Simulation Results

In this section, we report our simulation results to study the time-bounded localization problem. The performance metrics include the $Iteration_Bound$, which is the minimum number of communication rounds required to connect all the LCSs in any isolated LCS island, the number of isolated LCS islands, the maximum number of localized nodes in the largest isolated LCS island, the number of unlocalized nodes, and the estimated number of anchors required to physically localize the network. Note that the results reported for the node degree m summarize those from m-1 to m. As the node degree can not be directly controlled, Fig. 8 presents the number of instances each node degree appears in the simulations. Note that the following reported results are the average of all the instances at its corresponding node degree.

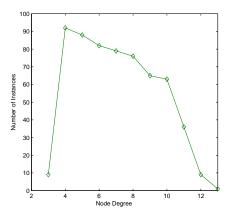


Fig. 8. The number of instances for each node degree.

Fig. 9 reports the results regarding how many nodes are unlocalizable, how many nodes can be localized in the largest isolated island, and how many anchors are required to physically localize the network. Generally speaking, all the curves are monotonic from node degree 3 to 12. An exception appears at node degree 13. The reason lies in that the number of instances at degree 13 is very low as shown in Fig. 8; thus the reported result cannot represent the general property of degree 13. When the node degree reaches 10, almost all the nodes become localizable, and about 75% of the nodes can be localized at the largest island.

Fig. 10 reports the number of isolated islands identified by the proposed algorithm *vs*. the node degree. Generally

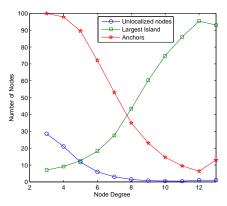


Fig. 9. The numbers of the nodes that are localized in the largest island and that are unlocalized, and the number of anchors required to physically localize the network.

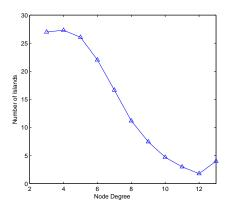


Fig. 10. The number of Isolated Islands.

speaking, this is a decreasing curve because the LCSs have more chances to transform to each other when the node degree is larger. An exception appears when the node degree varies from 3 to 4. A possible reason is that the degree 4 is still a low degree but more nodes become localizable when constructing more LCSs comparing to the degree 3. The number of islands is relatively high and decreases fast when the node degree is less than 10. The curve goes down slowly when it passes the point (degree) 10, where the number of isolated islands is about 5. The exception at node degree 13 is resulted from the low number of instances at degree 13, as elaborated for Fig. 9.

Fig. 11 reports the iteration bounds of the network's localizability for given node degrees under both the newly defined essential localization and the traditional trilateration localization. A maximum localization time represents the worst case among all the instances for the given node degree in the simulations. It is easy to observe that the proposed essential localization algorithm significantly outperforms the trilateration localization in terms of localization time. Note that the standard deviations of the reported average essential localization time and the average trilateration localization time are about 62% and 58% of the

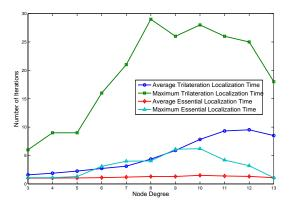


Fig. 11. Iteration Bound.

mean values, respectively. It is interesting to observe that the maximum essential iteration bound in the worst case is roughly equal to $\frac{d}{R}$, where R is the communication range. The essential localization bound curve always peaks at the node degree 10, which demonstrates a change in the trend in both Fig. 9 and Fig. 10, where almost all the nodes become localizable and a large island is formed. A possible reason for the curves' decrease after 10 is that most of the LCSs are mutually transformable and that the nodes' localizability becomes stable. When the node degree is less than 5, where the number of isolated islands is relatively large, the bound is always 1. This indicates that all the isolated islands are constructed in 1 iteration because the node degree is too low to satisfy the LCSs' transformation conditions. When the node degree reaches 12, the maximum bound is also about 1, where the node degree is large enough to build one big island to localize almost all the nodes (more than 96%). It is delighted to see that the average bound for all the node degrees are less than 2, which means that two rounds of communications are sufficient for essentially localizing a large number of nodes.

7 RELATED WORKS

The localization problem has been widely investigated in wireless sensor networks for many years and now it is still a hot research topic. In this section, we first summarize the theoretical results for localization. Then, major existing localization schemes are reviewed under the categories of physical positioning and relative positioning.

From graph theory's point of view, the localization problem asks how to assign a position to each node in the network such that the relations among the edges can be satisfied. Ref. [23] claims that the network localization problem is solvable in 2-dimensional and 3-dimensional space if and only if the network graph is globally *rigid*. An intuitive description of the rigidity is that the graph can not flex. A globally rigid graph is unique in the isometry of *d*-dimensional space. Generally speaking, the test for the global rigidity of a graph is NP-hard [24]. A stronger concept is the generic global rigidity. A graph is said to be generic if the set containing the coordinates of all its

points is algebraically independent over the rationals. Refs. [25] and [26] study a necessary but not sufficient condition for the generic global rigidity: If a graph G is generically globally rigid in d-dimensional space then G is redundantly rigid and (d+1)-connected. A graph is k-connected if it remains connected upon removal of any set of < k vertices. A graph is redundantly rigid in d-dimensional space if the removal of any single edge results in a graph that is also generically rigid. This condition has been proved to be both necessary and sufficient in 2-dimensional space by [27]. And a six-connected graph is proved to be generically globally rigid in 2-dimensional space by [27] as well. However, there exist redundantly rigid and at least (d+1)-connected graphs that are not globally rigid when d>2 [27].

In general, [23] has proved that the localization problem is NP-hard, and the result holds true even if the network is a unit-disk graph. For example, the wheel graph shown in Fig. 12 is globally rigid but can not be localized in polynomialtime. Fortunately, there exist some kind of graphs that can be localized easily, such as the (d+1)-lateration graph. A (d+1)-lateration graph is a graph that has a (d+1)laterative ordering. This is an ordering of all the vertices in the graph such that from any vertice with ordering j, j > d + 1, there are at least (d + 1) edges to the vertices earlier than j in the sequence. The (d+1)-lateration graph is globally rigid and has a polynomial-time localization solution in d-dimensional space [23]. The (d+1)-lateration graph can be localized by the geometrical multilateration method in polynomial-time in d-dimensional space. In a geometrical (d+1)-lateration method, a node can be localized by the geometrical localization when (d+1) number of its neighbors have been localized and the geometrical distances between the node and those neighbors are available. Refs. [5] and [6] prove that all the centralized and distributed implementations of the geometrical multilateration method are equivalent in localizing a (d+1)-lateration graph, given the graph and the anchors. Our time-bounded localization research focuses on the multilateration localization method because it can produce solutions in controllable polynomialtime.

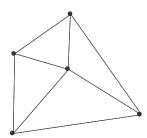


Fig. 12. The Wheel Graph.

Most existing works propose physical localization schemes because they employ physical anchors. A range-free positioning method is presented in [28] based on APIT (Area-based Point-In-Triangulation test) and some super anchors that have a much larger transmission range

than normal sensor nodes. Without super anchors, a bilateration based localization method is proposed in [29] to localize sparse networks. The complexity of this proposed method is exponential. In [30], the authors propose a trilateration based localization algorithm under the noisy distance measurement. Different triangulation based localization schemes are proposed in [8], [9], [31], which employ the relative distances towards the anchors obtained from time-difference-of-arrivals. A similar idea is employed in [32] to propose a silent self-positioning algorithm for underwater sensor networks. Another underwater localization algorithm, named 3DUL, is proposed in [33]. 3DUL employs three surface buoys as anchors and determines the inter-node distances through leveraging the low speed of sound. Mobile localization problem has been addressed in [34], where the actors (a type of nodes that collect and process sensor data and perform appropriate actions) limit their location update scopes based on the Voronoi diagram, and the sensors predict the movement of the actors based on the Kalman filtering of the previously received location updates. The time bound for localization has not been addressed in the literature. The existing anchor based works usually focus on the density of the anchors. They can not answer determinate questions such as how many anchors are necessary and where to deploy the anchors such that the network can be localized.

Without utilizing anchors, [35] proposes a SPA (Self-Positioning Algorithm) algorithm to build a relative coordinate system with the time-of-arrival based range information. Local information are collected, and each node builds its local coordinate system where the node itself is located at (0,0). Then, a global coordinate system is constructed by merging the local coordinate systems at the second step. The major difference between our proposed algorithm and SPA is the process of the local coordinate system construction and the time-bounded global localization. Ref. [36] proposes a multidimensional scaling (MDS) localization algorithm. MDS is centralized, and requires an initial estimation of the complete distance matrix. For relative localization, we propose a new concept of localizability for time bounded deterministic study in this paper. Compared with existing works such as [35], [36], our work is novel in that it introduces the time bound into the process of constructing local coordinate systems. We first formally define the time-bounded essential localization problem, then analyze its complexity, and finally present a practical solution.

So far, neither the theoretical nor the practical works has ever addressed the problem of time-bounded localization. Moreover, how to deploy minimum number of anchors such that the network's localizability is guaranteed is still open.

8 CONCLUSION AND FUTURE RESEARCH

In this paper, we have explained why the traditional definition of relative localization is inappropriate for evaluating the actual efficiency of localization in practice. To address this problem, we define *essential localization*, a novel problem to capture the overhead of localization in a sensor network. The complexity of the problem is studied, and an efficient distributed algorithm is proposed to perform time-bounded essential localization, whose performance are evaluated through simulation studies.

The concept of essential localization is proposed to compute the minimum required time for localization and the earliest time to start a location based application. The results presented in this paper are based on floodingbased routing protocols. They should vary when applications employ other protocols for routing. As the flooding property maximizes the information diffusion, the essential localization time derived in this paper should serve as the lower-bound. In the future, our research will focus on investigating the essential localization time for other widely recognized routing protocols (such as shortest path and the realtime protocol SPEED [37]). In addition, the study on essential localization has a broad impact on social network applications. Therefore we will apply the methodologies proposed in this research to the information diffusion problem in social networks.

ACKNOWLEDGMENT

The research was partially supported by the US National Science Foundation under grants CNS-0644247, CNS-0721669, CNS-0852673, CNS-0963957, and CNS-1017662.

REFERENCES

- M. Ding, D. Chen, K. Xing, and X. Cheng, "Location-centric storage for on-demand warning in sensor networks," in *IEEE INFOCOM*, March 13-17 2005, pp. 902 – 913, poster.
- [2] F. Liu, X. Cheng, and D. Chen, "Insider attacker detection in wireless sensor networks," in *IEEE INFOCOM*, Anchorage, Alaska, May 2007, pp. 1937–1945.
- [3] K. Xing, F. Liu, X. Cheng, and D. H.-C. Du, "Realtime detection of clone attacks in wireless sensor networks," in *The 28th Interna*tional Conference on Distributed Computing Systems (ICDCS 2008), Beijing, China, June 2008, pp. 3 –10.
- [4] M. Ding and X. Cheng, "Fault-tolerant target tracking in sensor networks," in *Proceedings of the 10th ACM international symposium* on *Mobile ad hoc networking and computing (Mobihoc'09)*, New Orleans, Louisiana, May 18-21 2009, pp. 125–134.
- [5] W. Cheng, A. Teymorian, L. Ma, X. Cheng, X. Lu, and Z. Lu, "Underwater localization in sparse 3d acoustic sensor networks," in *IEEE INFOCOM*, 2008, pp. 236–240.
- [6] A. Y. Teymorian, W. Cheng, L. Ma, X. Cheng, X. Lu, and Z. Lu, "3d underwater sensor network localization," *IEEE Transactions on Mobile Computing*, vol. 8, no. 12, pp. 1610–1621, 2009.
- [7] D. K. Goldenberg, P. Bihler, M. Cao, J. Fang, B. D. O. Anderson, A. S. Morse, and Y. R. Yang, "Localization in sparse networks using sweeps," in *MobiCom*, 2006, pp. 110–121.
- [8] X. Cheng, A. Thaeler, G. Xue, and D. Chen, "TPS: A time-based positioning scheme for outdoor wireless sensor networks," in INFOCOM, 2004, pp. 2685–2696.
- [9] A. Thaeler, M. Ding, and X. Cheng, "iTPS: An improved location discovery scheme for sensor networks with long range beacons," *Journal of Parallel and Distributed Computing*, vol. 65, no. 2, pp. 98–106, 2005.
- [10] D. Goldenberg, "Fine-grained localization in sensor and ad-hoc networks," Ph.D. dissertation, Yale University, 2006.
- [11] R. M. Karp, R. E. Miller, and J. W. Thatcher, "Reducibility among combinatorial problems," *The Journal of Symbolic Logic*, vol. 40, no. 4, pp. 618–619, December 1975.

- [12] M. Garey and D. Johnson, Computers and Intractability: A Guide to the Theory of NP-Completeness. New York, NY, USA: W.H. Freeman & Co., 1979.
- [13] C. C. B.N. Clark and D. Johnson, "Unit disk graphs," Discrete Mathematics 86, pp. 165–177, 1990.
- [14] P.-J. Wan, K. M. Alzoubi, and O. Frieder, "Distributed construction of connected dominating set in wireless ad hoc networks," *Mob. Netw. Appl.*, vol. 9, no. 2, pp. 141–149, 2004.
- [15] X. Cheng, X. Huang, D. Li, W. Wu, and D.-Z. Du, "A polynomial-time approximation scheme for the minimum-connected dominating set in ad hoc wireless networks," *Networks*, vol. 42, no. 4, pp. 202–208, 2003.
- [16] X. Cheng, M. Ding, D. H. Du, and X. Jia, "Virtual backbone construction in multihop ad hoc wireless networks," Wireless Communications and Mobile Computing, vol. 6, pp. 183–190, 2006.
- [17] K. Sakai, S. C.-H. Huang, W.-S. Ku, M.-T. Sun, and X. Cheng, "Timer-based cds construction in wireless ad hoc networks," *IEEE Transactions on Mobile Computing*, vol. 10, no. 10, pp. 1388–1402, October 2011.
- [18] J. Blum, M. Ding, A. Thaeler, and X. Cheng, "Connected dominating set in sensor networks and manets," *Handbook of Combinatorial Optimization*, pp. 329–369, 2005.
- [19] S. Kutten and D. Peleg, "Fast distributed construction of small k-dominating sets and applications," *J. Algorithms*, vol. 28, no. 1, pp. 40–66, 1998.
- [20] L. D. Penso and V. C. Barbosa, "A distributed algorithm to find k-dominating sets," *Discrete Appl. Math.*, vol. 141, no. 1-3, pp. 243–253, 2004.
- [21] F. Zou, Z. Zhang, and W. Wu, "Latency-bounded minimum influential node selection in social networks," in WASA '09: Proceedings of the 4th International Conference on Wireless Algorithms, Systems, and Applications. Berlin, Heidelberg: Springer-Verlag, 2009, pp. 519–526.
- [22] X. Zhu, J. Yu, W. Lee, and D. Kim, "New dominating sets in social networks," *Journal Of Global Optimization*, p. online, 2010.
- [23] J. Aspnes, T. Eren, D. K. Goldenberg, A. S. Morse, W. Whiteley, Y. R. Yang, B. D. O. Anderson, and P. N. Belhumeur, "A theory of network localization," *IEEE Transactions on Mobile Computing*, vol. 5, no. 12, pp. 1663–1678, 2006.
- [24] J. Saxe, "Embeddability of weighted graphs in k-space is strongly np-hard," in 17th Allerton Conf. Comm., Control and Computing, 1979, pp. 480–489.
- [25] R. Connelly, "Generic global rigidity," Discrete Comput. Geom., vol. 33, no. 4, pp. 549–563, 2005.
- [26] B. Hendrickson, "Conditions for unique graph realizations," SIAM J. Comput., vol. 21, no. 1, pp. 65–84, 1992.
- [27] B. Jackson and T. Jordán, "Connected rigidity matroids and unique realizations of graphs," *J. Comb. Theory Ser. B*, vol. 94, no. 1, pp. 1–29, 2005.
- [28] T. He, C. Huang, B. M. Blum, J. A. Stankovic, and T. Abdelzaher, "Range-free localization schemes for large scale sensor networks," in *MobiCom '03: Proceedings of the 9th annual international conference on Mobile computing and networking*. New York, NY, USA: ACM, 2003, pp. 81–95.
- [29] D. K. Goldenberg, P. Bihler, M. Cao, J. Fang, B. D. O. Anderson, A. S. Morse, and Y. R. Yang, "Localization in sparse networks using sweeps," in *MobiCom '06: Proceedings of the 12th annual interna*tional conference on Mobile computing and networking. New York, NY, USA: ACM, 2006, pp. 110–121.
- [30] D. Moore, J. Leonard, D. Rus, and S. Teller, "Robust distributed network localization with noisy range measurements," in SenSys '04: Proceedings of the 2nd international conference on Embedded networked sensor systems. New York, NY, USA: ACM, 2004, pp. 50–61.
- [31] F. Liu, X. Cheng, D. Hua, and D. Chen, "Location discovery for sensor networks with short range beacons," *International Journal* on Ad Hoc and Ubiquitous Computing, vol. 4, no. 3/4, pp. 125–136, April 2009.
- [32] X. Cheng, H. Shu, Q. Liang, and D. H.-C. Du, "Silent positioning in underwater acoustic sensor networks," *IEEE Transactions on Vehicular Technology*, vol. 57, no. 3, pp. 1756–1766, May 2008.
- [33] M. T. Isik and O. B. Akan, "A three dimensional localization algorithm for underwater acoustic sensor networks," *Trans. Wireless. Comm.*, vol. 8, pp. 4457–4463, September 2009.
- [34] T. Melodia, D. Pompili, and I. F. Akyldiz, "Handling mobility in wireless sensor and actor networks," *IEEE Transactions on Mobile Computing*, vol. 9, pp. 160–173, February 2010.

- [35] S. Capkun, M. Hamdi, and J. Hubaux, "Gps-free positioning in mobile ad-hoc networks," in HICSS '01: Proceedings of the 34th Annual Hawaii International Conference on System Sciences (HICSS-34)-Volume 9. Washington, DC, USA: IEEE Computer Society, 2001, p. 9008. [36] Y. Shang and W. Ruml, "Improved mds-based localization," in *IEEE*
- INFOCOM, 2004, pp. 2640-2651.
- [37] T. He, J. A. Stankovic, C. Lu, and T. Abdelzaher, "Speed: A stateless protocol for real-time communication in sensor networks," in Proceedings of the 23rd International Conference on Distributed Computing Systems, ser. ICDCS '03. Washington, DC, USA: IEEE Computer Society, 2003, pp. 46–. [Online]. Available: http://dl.acm.org/citation.cfm?id=850929.851919